

**Site Details:**

Land North of Irlam Station

**Client Ref:** 4500355959  
**Report Ref:** GS-5545542  
**Grid Ref:** 371016, 393554

**Map Name:** County Series


**Map date:** 1848

**Scale:** 1:10,560

**Printed at:** 1:10,560



Surveyed 1938  
 Revised 1938  
 Edition 1938  
 Copyright N/A  
 Levelled N/A

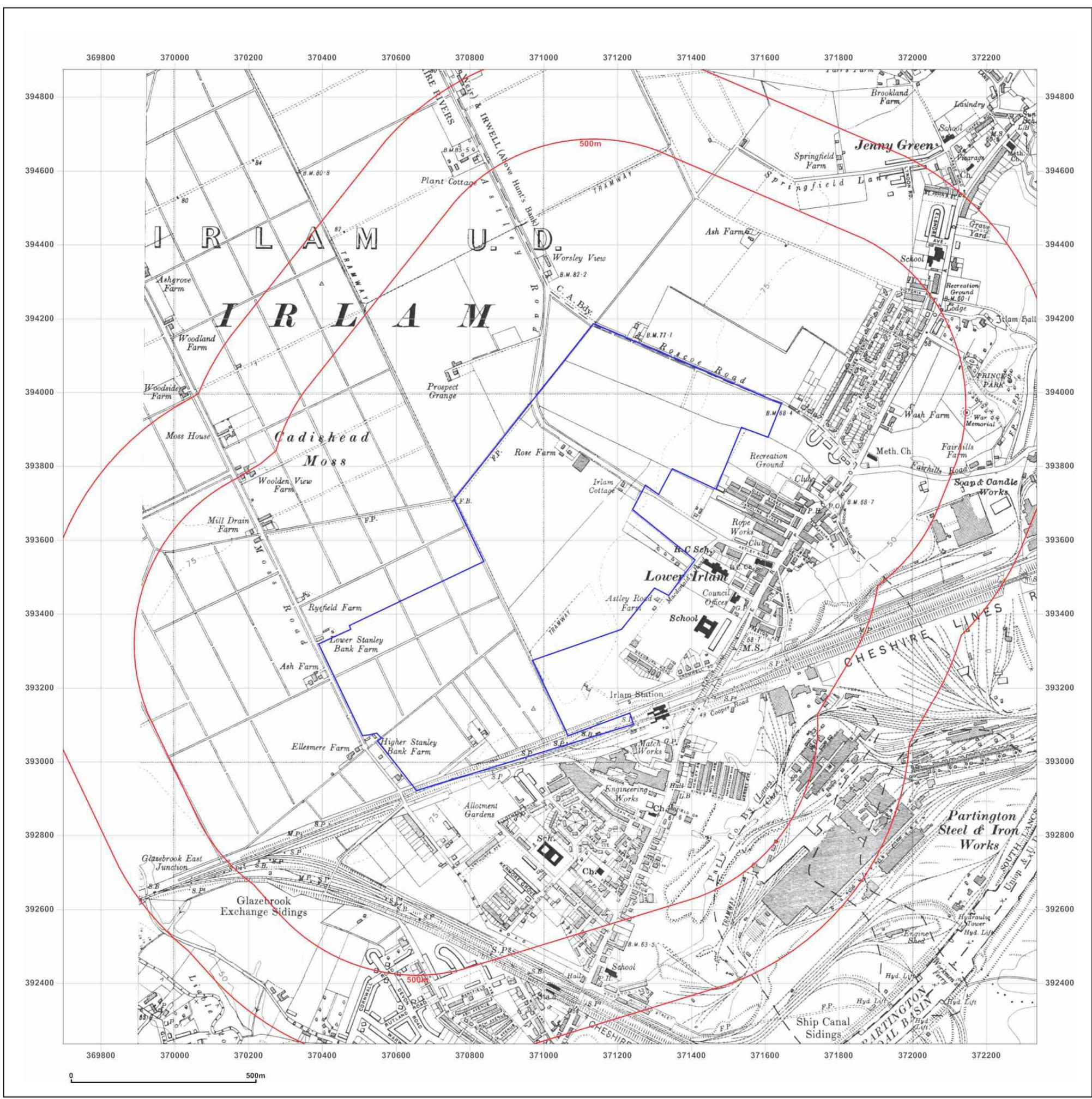


Produced by  
 Groundsure Insights  
 T: 08444 159000  
 E: [info@groundsure.com](mailto:info@groundsure.com)  
 W: [www.groundsure.com](http://www.groundsure.com)

© Crown copyright and database rights 2018 Ordnance Survey 100035207

Production date: 19 October 2018

Map legend available at:  
[www.groundsure.com/sites/default/files/groundsure\\_legend.pdf](http://www.groundsure.com/sites/default/files/groundsure_legend.pdf)



**Site Details:**

Land North of Irlam Station

**Client Ref:** 4500355959  
**Report Ref:** GS-5545542  
**Grid Ref:** 371016, 393554

**Map Name:** County Series

**Map date:** 1848-1849

**Scale:** 1:10,560

**Printed at:** 1:10,560



Surveyed 1847  
 Revised N/A  
 Edition 1849  
 Copyright N/A  
 Levelled N/A

Surveyed 1845  
 Revised N/A  
 Edition 1848  
 Copyright N/A  
 Levelled N/A

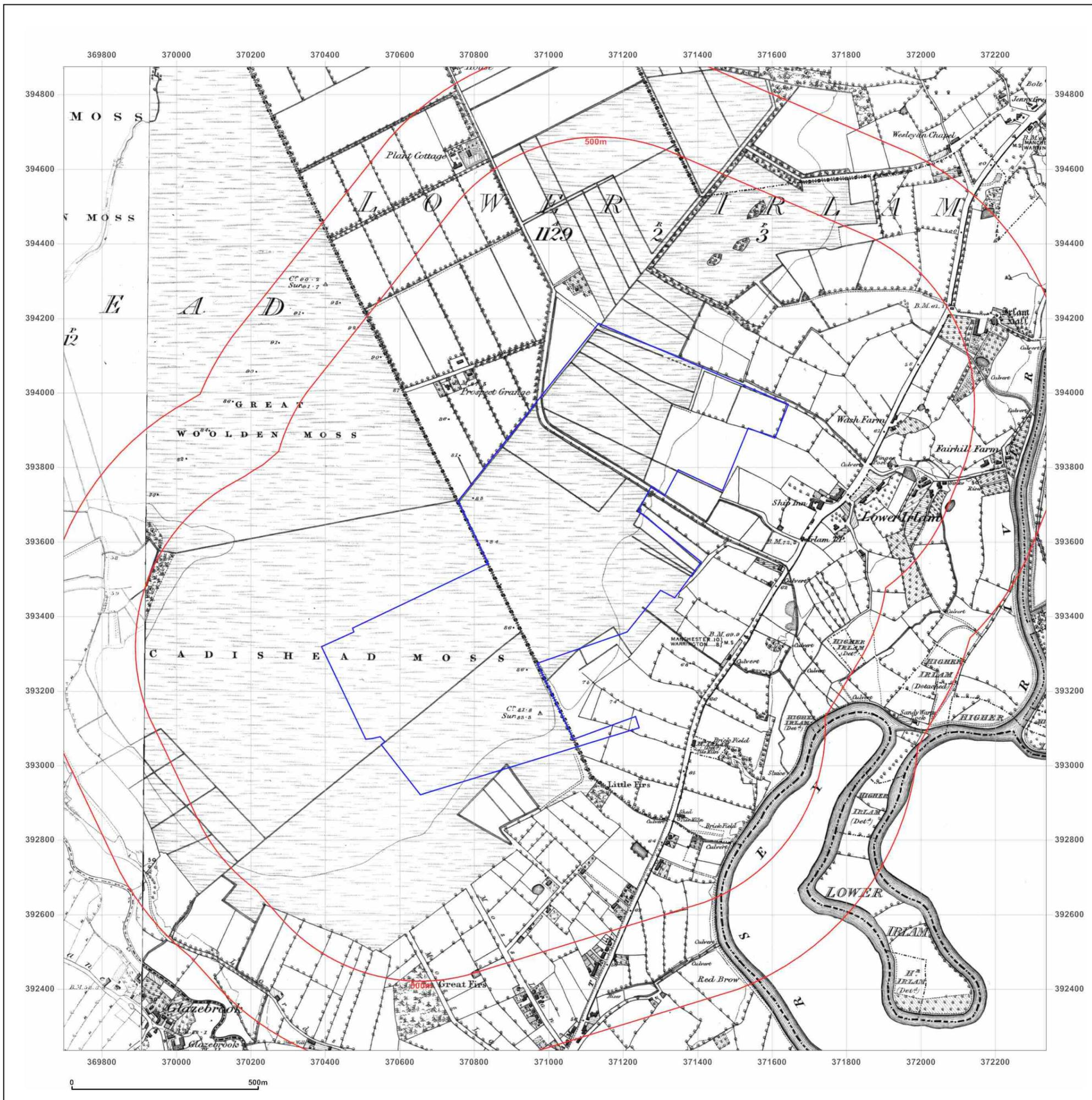


Produced by  
 Groundsure Insights  
 T: 08444 159000  
 E: [info@groundsure.com](mailto:info@groundsure.com)  
 W: [www.groundsure.com](http://www.groundsure.com)

© Crown copyright and database rights 2018 Ordnance Survey 100035207

Production date: 19 October 2018

Map legend available at:  
[www.groundsure.com/sites/default/files/groundsure\\_legend.pdf](http://www.groundsure.com/sites/default/files/groundsure_legend.pdf)



**Site Details:**

Land North of Irlam Station

**Client Ref:** 4500355959  
**Report Ref:** GS-5545542  
**Grid Ref:** 371016, 393554

**Map Name:** County Series

**Map date:** 1891-1894

**Scale:** 1:10,560

**Printed at:** 1:10,560



Surveyed 1891  
 Revised 1891  
 Edition 1891  
 Copyright N/A  
 Levelled N/A

Surveyed 1894  
 Revised 1894  
 Edition 1894  
 Copyright N/A  
 Levelled N/A

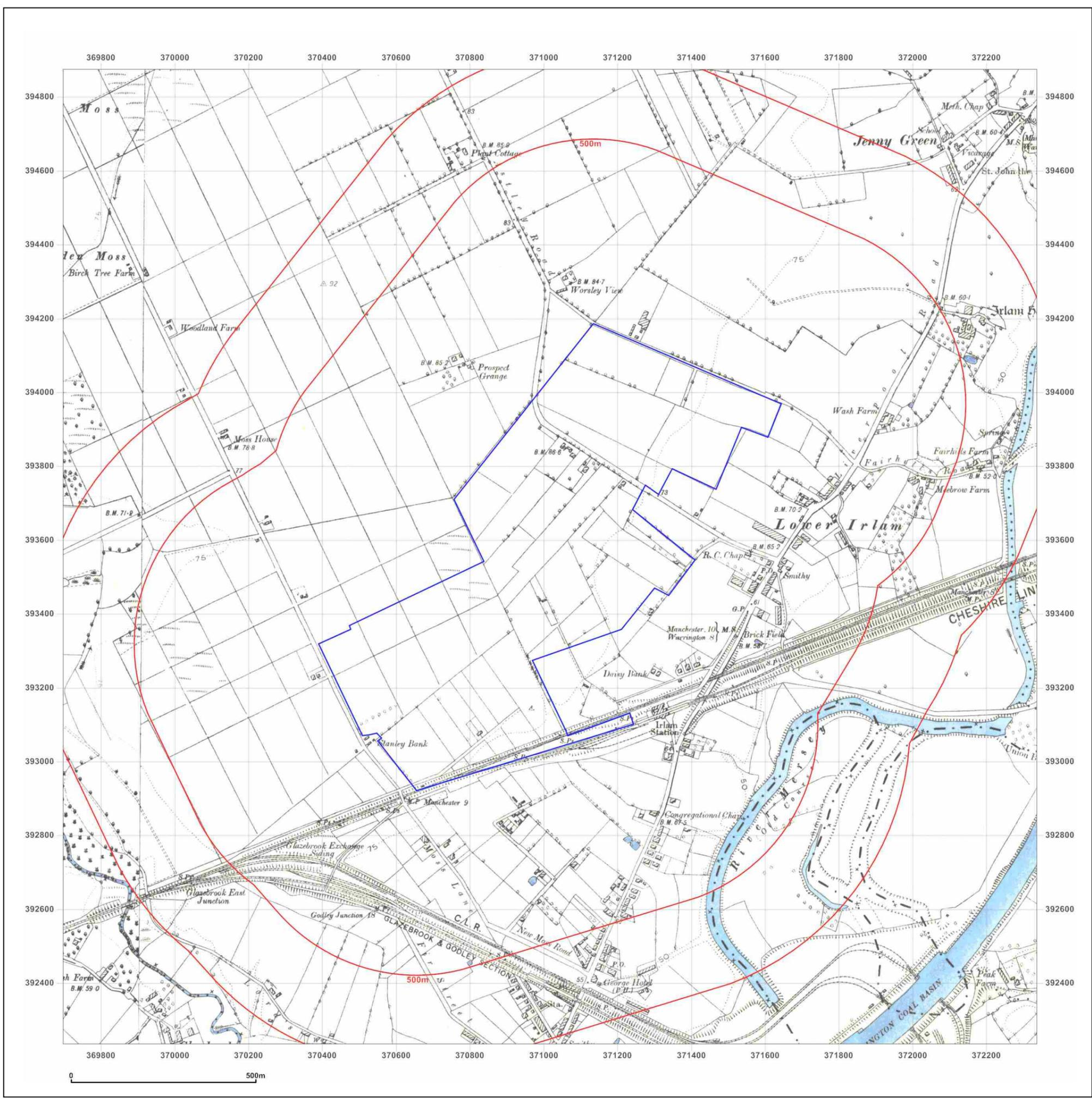


Produced by  
 Groundsure Insights  
 T: 08444 159000  
 E: [info@groundsure.com](mailto:info@groundsure.com)  
 W: [www.groundsure.com](http://www.groundsure.com)

© Crown copyright and database rights 2018 Ordnance Survey 100035207

Production date: 19 October 2018

Map legend available at:  
[www.groundsure.com/sites/default/files/groundsure\\_legend.pdf](http://www.groundsure.com/sites/default/files/groundsure_legend.pdf)



**Site Details:**

Land North of Irlam Station

**Client Ref:** 4500355959  
**Report Ref:** GS-5545542  
**Grid Ref:** 371016, 393554

**Map Name:** County Series

**Map date:** 1897

**Scale:** 1:10,560

**Printed at:** 1:10,560



Surveyed 1876  
 Revised 1897  
 Edition 1897  
 Copyright N/A  
 Levelled N/A

---

Surveyed 1876  
 Revised 1897  
 Edition 1897  
 Copyright N/A  
 Levelled N/A

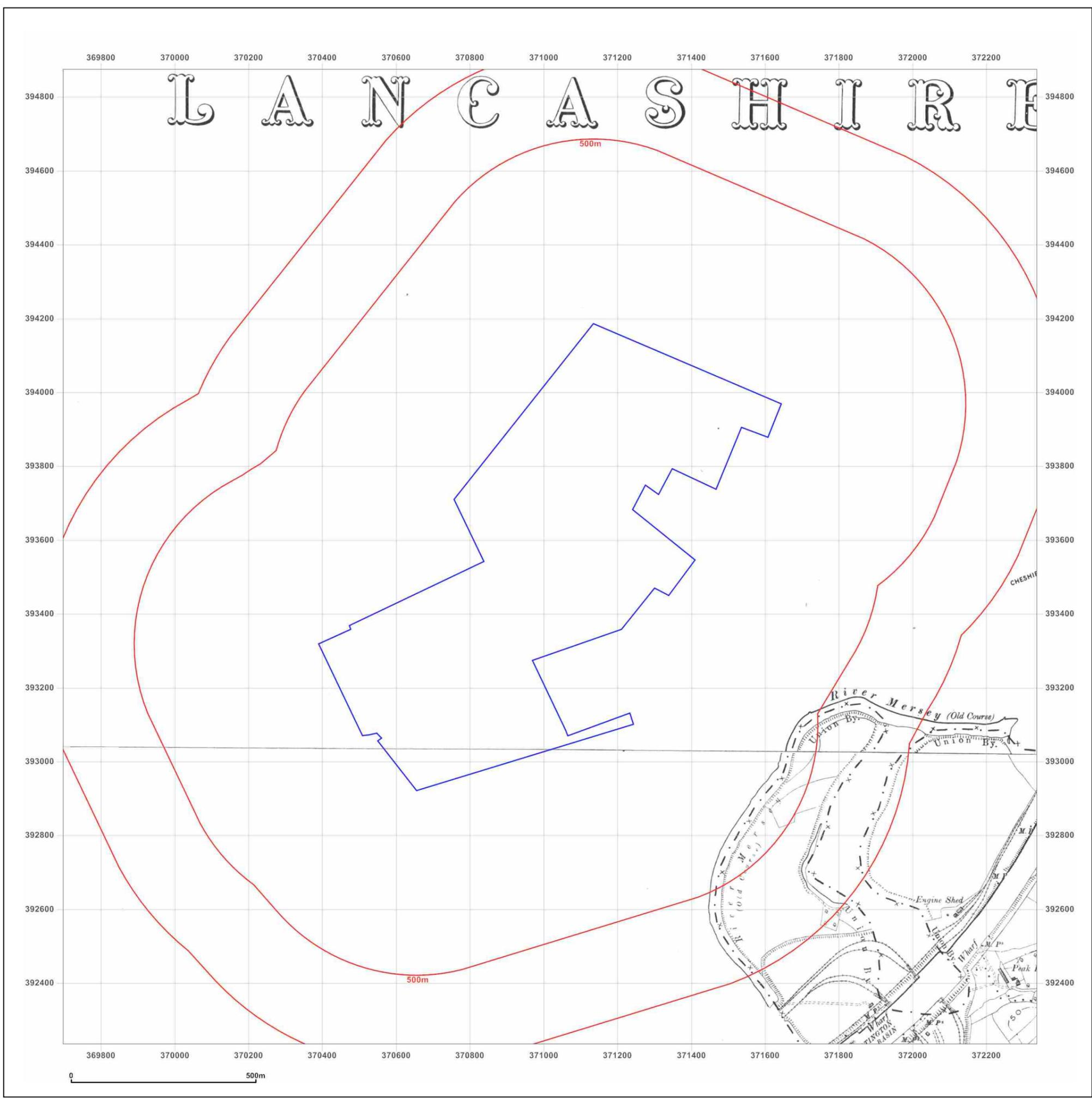


Produced by  
 Groundsure Insights  
 T: 08444 159000  
 E: [info@groundsure.com](mailto:info@groundsure.com)  
 W: [www.groundsure.com](http://www.groundsure.com)

© Crown copyright and database rights 2018 Ordnance Survey 100035207

Production date: 19 October 2018

Map legend available at:  
[www.groundsure.com/sites/default/files/groundsure\\_legend.pdf](http://www.groundsure.com/sites/default/files/groundsure_legend.pdf)



**Site Details:**

Land North of Irlam Station

**Client Ref:** 4500355959  
**Report Ref:** GS-5545542  
**Grid Ref:** 371016, 393554

**Map Name:** County Series

**Map date:** 1904-1905

**Scale:** 1:10,560

**Printed at:** 1:10,560



Surveyed 1891  
 Revised 1905  
 Edition 1905  
 Copyright N/A  
 Levelled N/A

Surveyed 1888  
 Revised 1904  
 Edition 1904  
 Copyright N/A  
 Levelled N/A

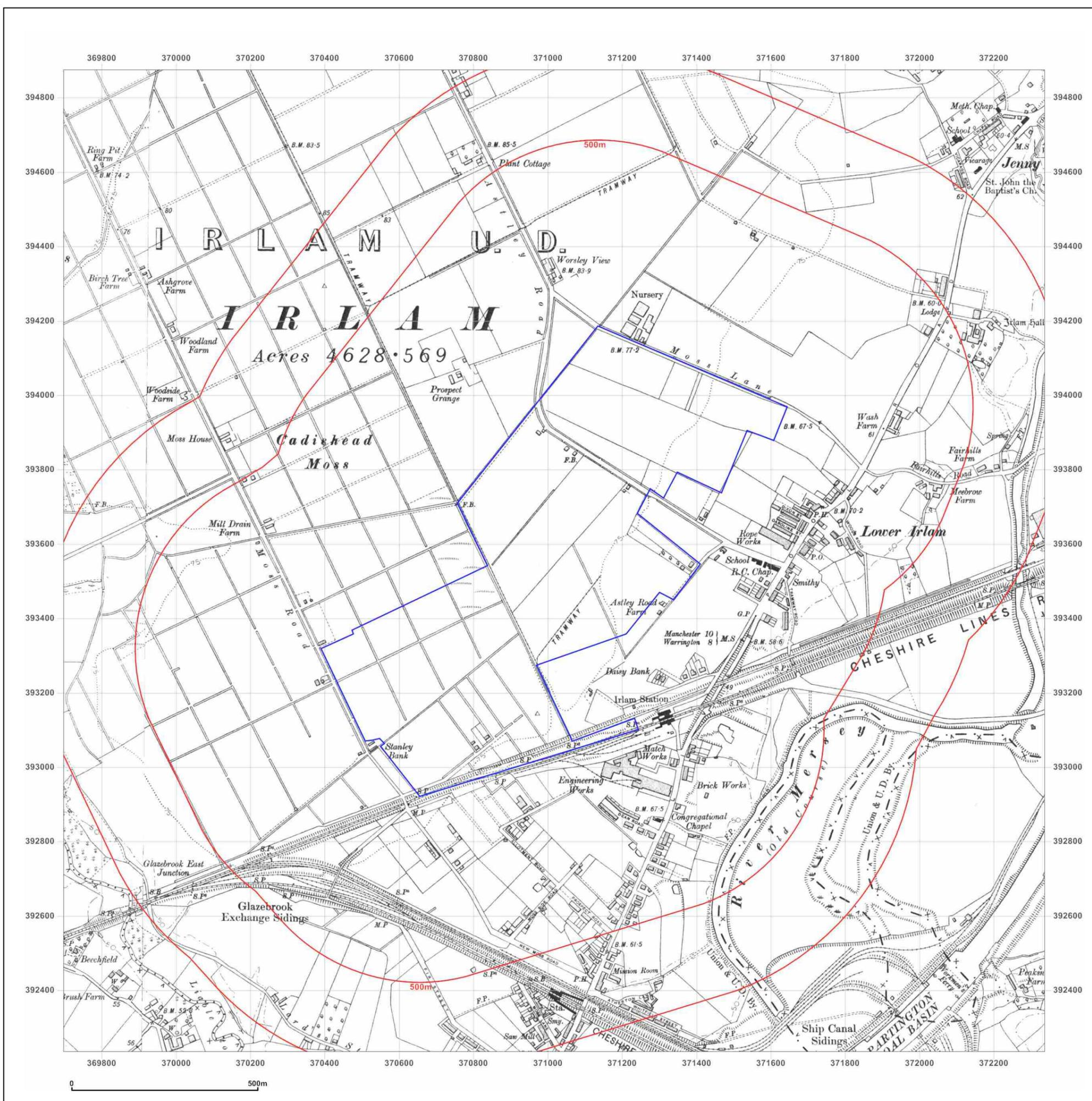


Produced by  
 Groundsure Insights  
 T: 08444 159000  
 E: [info@groundsure.com](mailto:info@groundsure.com)  
 W: [www.groundsure.com](http://www.groundsure.com)

© Crown copyright and database rights 2018 Ordnance Survey 100035207

Production date: 19 October 2018

Map legend available at:  
[www.groundsure.com/sites/default/files/groundsure\\_legend.pdf](http://www.groundsure.com/sites/default/files/groundsure_legend.pdf)



**Site Details:**

Land North of Irlam Station

**Client Ref:** 4500355959  
**Report Ref:** GS-5545542  
**Grid Ref:** 371016, 393554

**Map Name:** County Series

**Map date:** 1904-1908

**Scale:** 1:10,560

**Printed at:** 1:10,560



Surveyed 1874  
 Revised 1904  
 Edition 1904  
 Copyright N/A  
 Levelled N/A

Surveyed 1874  
 Revised 1908  
 Edition 1908  
 Copyright N/A  
 Levelled N/A

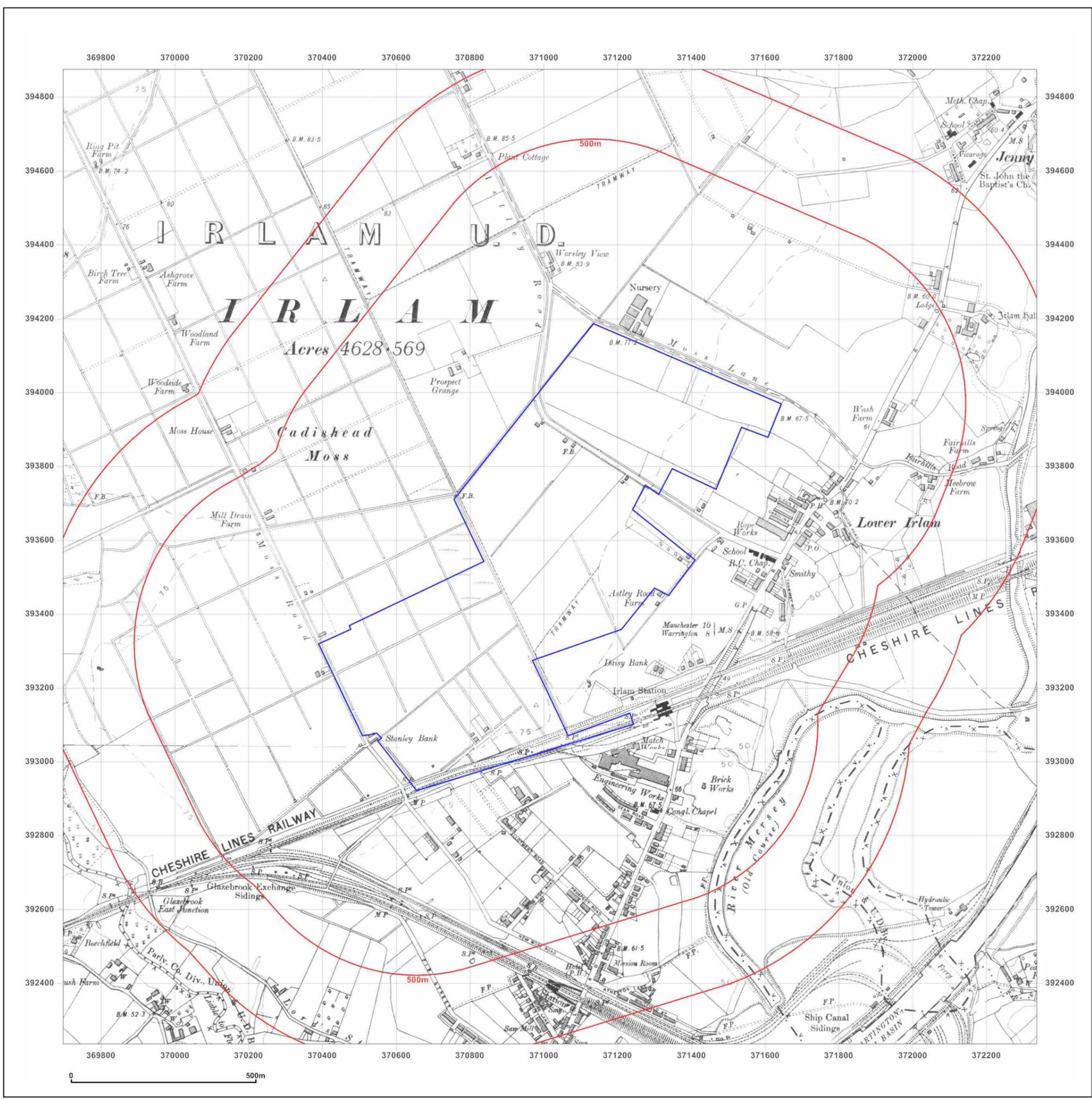


Produced by  
 Groundsure Insights  
 T: 08444 159000  
 E: [info@groundsure.com](mailto:info@groundsure.com)  
 W: [www.groundsure.com](http://www.groundsure.com)

© Crown copyright and database rights 2018 Ordnance Survey 100035207

Production date: 19 October 2018

Map legend available at:  
[www.groundsure.com/sites/default/files/groundsure\\_legend.pdf](http://www.groundsure.com/sites/default/files/groundsure_legend.pdf)



**Site Details:**

Land North of Irlam Station

**Client Ref:** 4500355959  
**Report Ref:** GS-5545542  
**Grid Ref:** 371016, 393554

**Map Name:** County Series

**Map date:** 1904-1908

**Scale:** 1:10,560

**Printed at:** 1:10,560



Surveyed 1874  
 Revised 1904  
 Edition 1904  
 Copyright N/A  
 Levelled N/A

Surveyed 1874  
 Revised 1908  
 Edition 1908  
 Copyright N/A  
 Levelled N/A

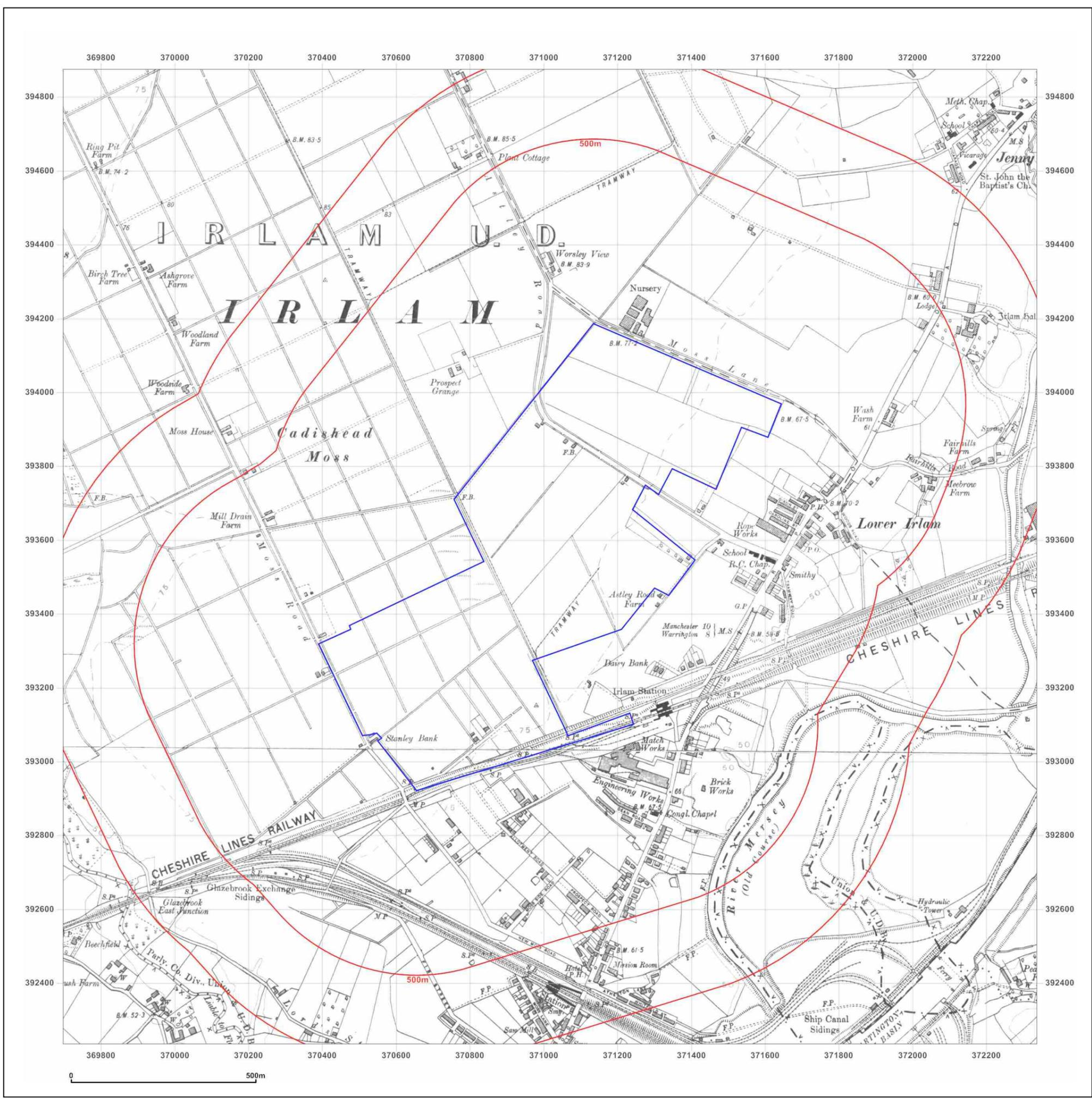


Produced by  
 Groundsure Insights  
 T: 08444 159000  
 E: [info@groundsure.com](mailto:info@groundsure.com)  
 W: [www.groundsure.com](http://www.groundsure.com)

© Crown copyright and database rights 2018 Ordnance Survey 100035207

Production date: 19 October 2018

Map legend available at:  
[www.groundsure.com/sites/default/files/groundsure\\_legend.pdf](http://www.groundsure.com/sites/default/files/groundsure_legend.pdf)



**Site Details:**

Land North of Irlam Station

**Client Ref:** 4500355959  
**Report Ref:** GS-5545542  
**Grid Ref:** 371016, 393554

**Map Name:** County Series

**Map date:** 1904-1908

**Scale:** 1:10,560

**Printed at:** 1:10,560



Surveyed 1874  
 Revised 1904  
 Edition 1904  
 Copyright N/A  
 Levelled N/A

Surveyed 1874  
 Revised 1908  
 Edition 1908  
 Copyright N/A  
 Levelled N/A

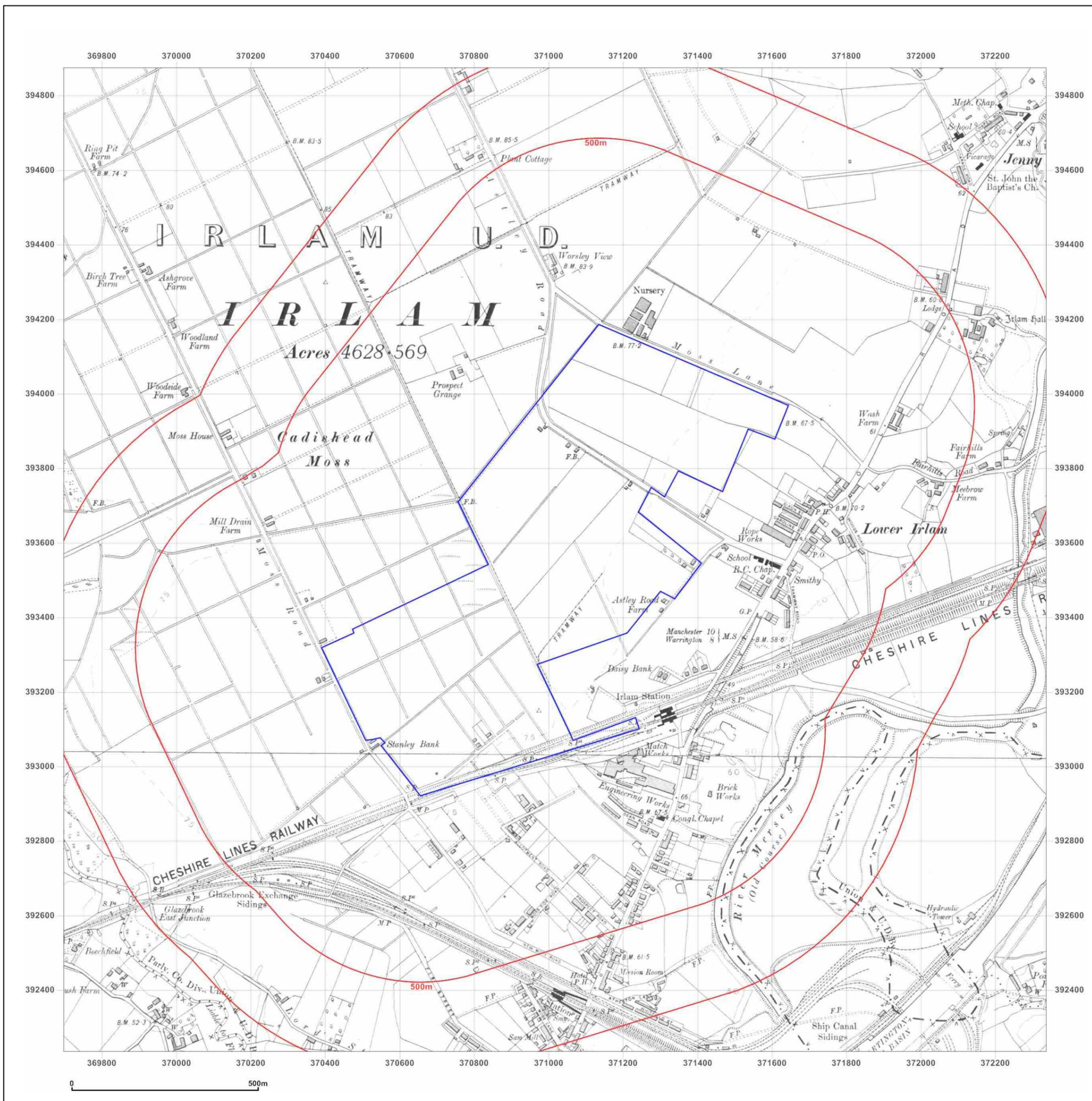


Produced by  
 Groundsure Insights  
 T: 08444 159000  
 E: [info@groundsure.com](mailto:info@groundsure.com)  
 W: [www.groundsure.com](http://www.groundsure.com)

© Crown copyright and database rights 2018 Ordnance Survey 100035207

Production date: 19 October 2018

Map legend available at:  
[www.groundsure.com/sites/default/files/groundsure\\_legend.pdf](http://www.groundsure.com/sites/default/files/groundsure_legend.pdf)





**Site Details:**

Land North of Irlam Station

**Client Ref:** 4500355959  
**Report Ref:** GS-5545542  
**Grid Ref:** 371016, 393554

**Map Name:** County Series

**Map date:** 1929

**Scale:** 1:10,560

**Printed at:** 1:10,560



Surveyed 1847  
 Revised 1926  
 Edition 1926  
 Copyright 1929  
 Levelled 1926

Surveyed 1844  
 Revised 1926  
 Edition 1926  
 Copyright 1929  
 Levelled 1926

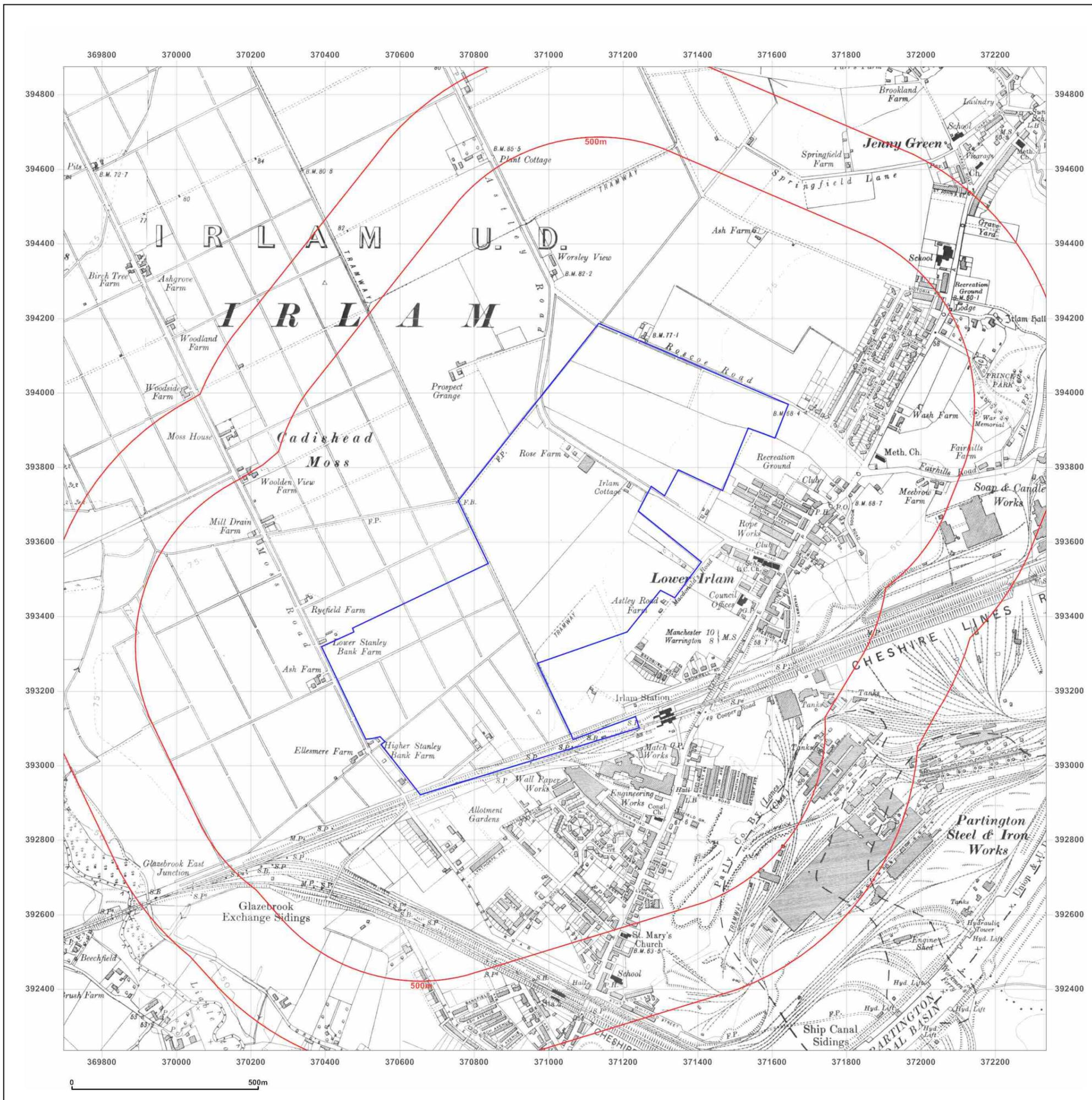


Produced by  
 Groundsure Insights  
 T: 08444 159000  
 E: [info@groundsure.com](mailto:info@groundsure.com)  
 W: [www.groundsure.com](http://www.groundsure.com)

© Crown copyright and database rights 2018 Ordnance Survey 100035207

Production date: 19 October 2018

Map legend available at:  
[www.groundsure.com/sites/default/files/groundsure\\_legend.pdf](http://www.groundsure.com/sites/default/files/groundsure_legend.pdf)



**Site Details:**

Land North of Irlam Station

**Client Ref:** 4500355959  
**Report Ref:** GS-5545542  
**Grid Ref:** 371016, 393554

**Map Name:** County Series

**Map date:** 1929

**Scale:** 1:10,560

**Printed at:** 1:10,560



Surveyed 1844  
 Revised 1926  
 Edition 1926  
 Copyright 1929  
 Levelled 1926

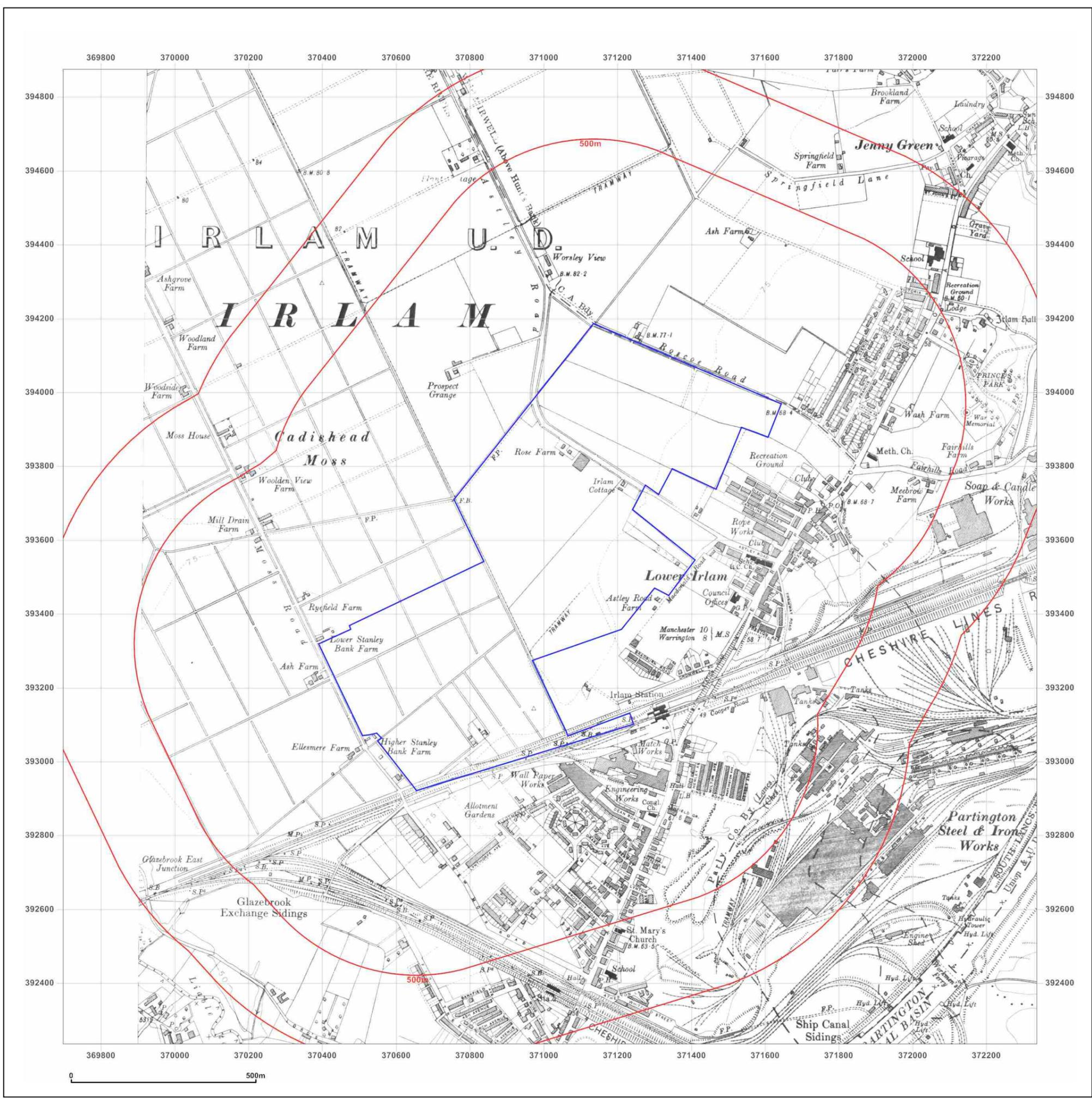


Produced by  
 Groundsure Insights  
 T: 08444 159000  
 E: [info@groundsure.com](mailto:info@groundsure.com)  
 W: [www.groundsure.com](http://www.groundsure.com)

© Crown copyright and database rights 2018 Ordnance Survey 100035207

Production date: 19 October 2018

Map legend available at:  
[www.groundsure.com/sites/default/files/groundsure\\_legend.pdf](http://www.groundsure.com/sites/default/files/groundsure_legend.pdf)



**Site Details:**

Land North of Irlam Station

**Client Ref:** 4500355959  
**Report Ref:** GS-5545542  
**Grid Ref:** 371016, 393554

**Map Name:** County Series

**Map date:** 1951-1952

**Scale:** 1:10,560

**Printed at:** 1:10,560



Surveyed 1847  
 Revised 1951  
 Edition 1951  
 Copyright N/A  
 Levelled N/A

Surveyed 1844  
 Revised 1949  
 Edition 1952  
 Copyright N/A  
 Levelled 1949

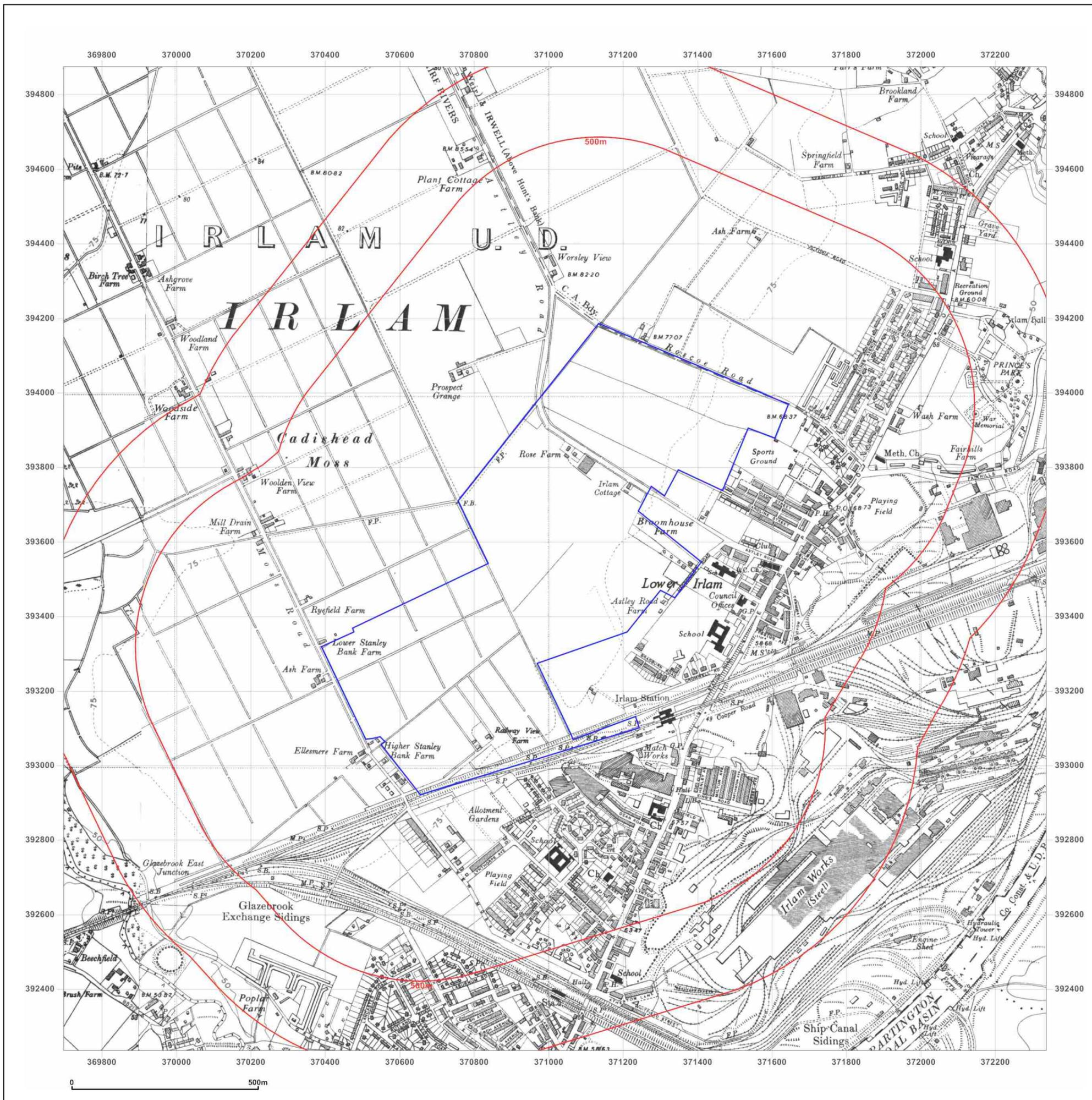


Produced by  
 Groundsure Insights  
 T: 08444 159000  
 E: [info@groundsure.com](mailto:info@groundsure.com)  
 W: [www.groundsure.com](http://www.groundsure.com)

© Crown copyright and database rights 2018 Ordnance Survey 100035207

Production date: 19 October 2018

Map legend available at:  
[www.groundsure.com/sites/default/files/groundsure\\_legend.pdf](http://www.groundsure.com/sites/default/files/groundsure_legend.pdf)



**Site Details:**

Land North of Irlam Station

**Client Ref:** 4500355959  
**Report Ref:** GS-5545542  
**Grid Ref:** 371016, 393554

**Map Name:** County Series

**Map date:** 1949-1952

**Scale:** 1:10,560

**Printed at:** 1:10,560



Surveyed 1874  
 Revised 1949  
 Edition 1949  
 Copyright N/A  
 Levelled 1927

Surveyed 1876  
 Revised 1949  
 Edition N/A  
 Copyright 1952  
 Levelled 1927

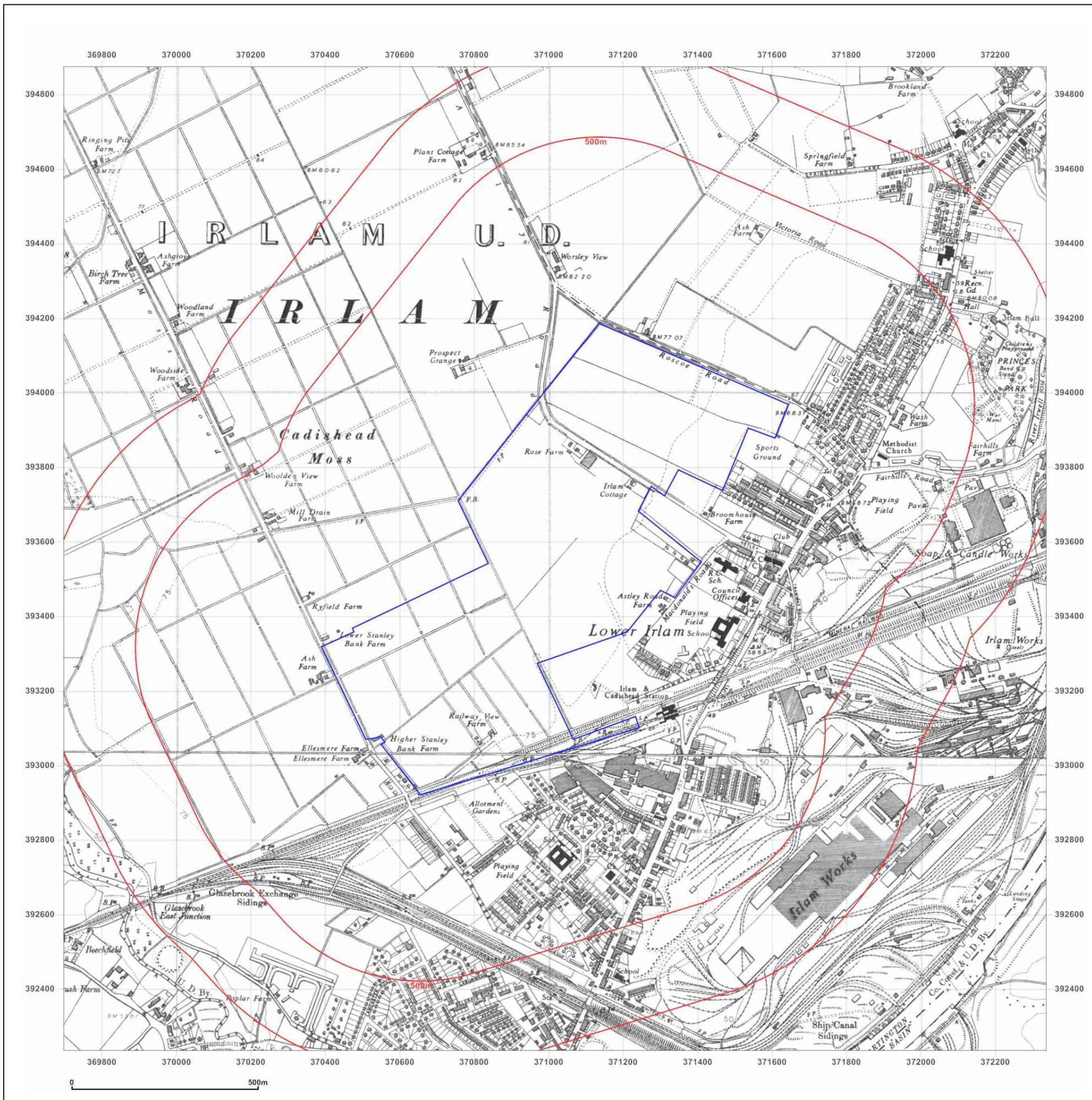


Produced by  
 Groundsure Insights  
 T: 08444 159000  
 E: [info@groundsure.com](mailto:info@groundsure.com)  
 W: [www.groundsure.com](http://www.groundsure.com)

© Crown copyright and database rights 2018 Ordnance Survey 100035207

Production date: 19 October 2018

Map legend available at:  
[www.groundsure.com/sites/default/files/groundsure\\_legend.pdf](http://www.groundsure.com/sites/default/files/groundsure_legend.pdf)



**Site Details:**

Land North of Irlam Station

**Client Ref:** 4500355959  
**Report Ref:** GS-5545542  
**Grid Ref:** 371016, 393554

**Map Name:** Provisional

**Map date:** 1954

**Scale:** 1:10,560

**Printed at:** 1:10,560



Surveyed N/A  
 Revised 1954  
 Edition N/A  
 Copyright 1954  
 Levelled N/A

Surveyed N/A  
 Revised 1954  
 Edition N/A  
 Copyright 1954  
 Levelled N/A

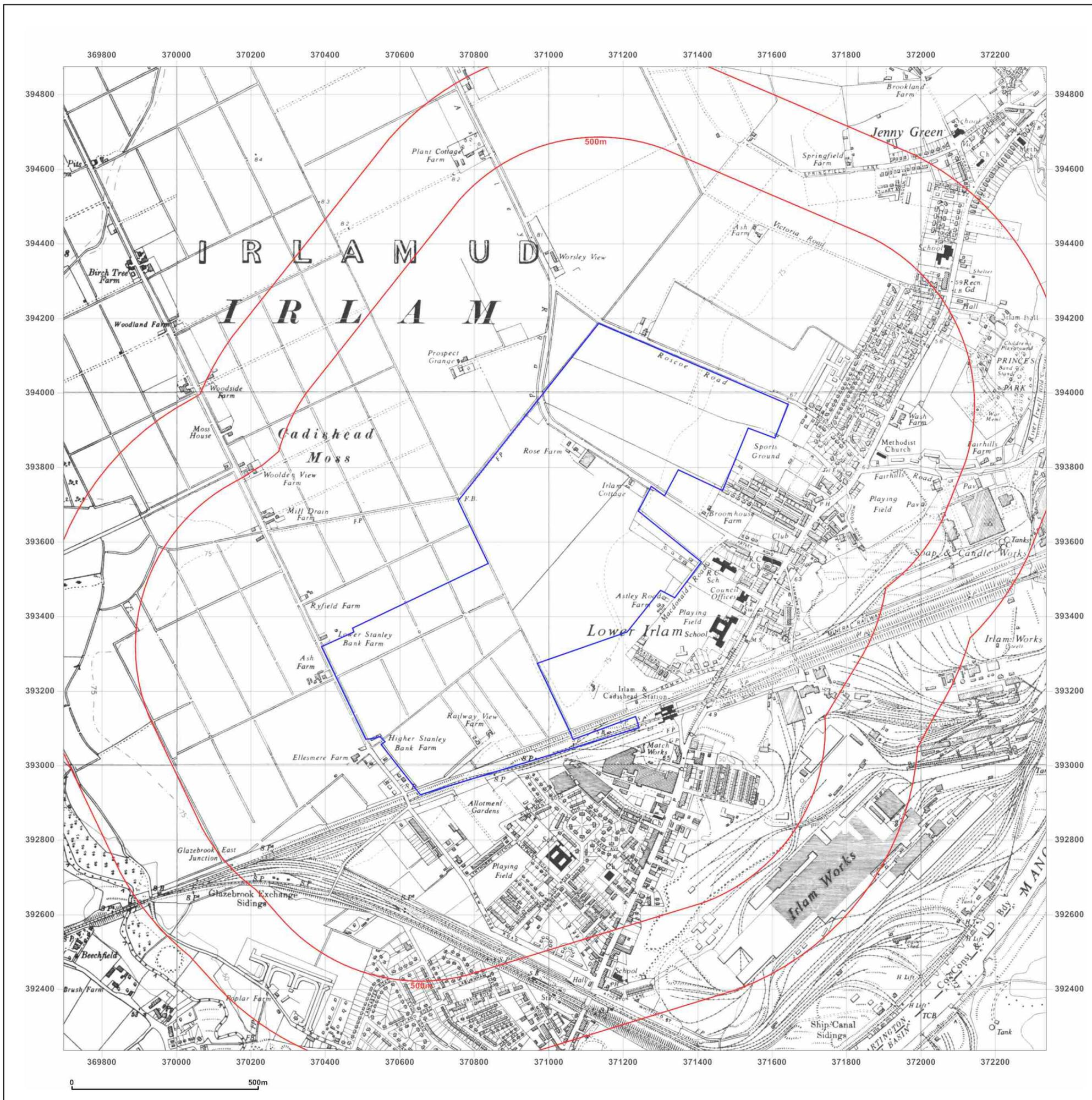


Produced by  
 Groundsure Insights  
 T: 08444 159000  
 E: [info@groundsure.com](mailto:info@groundsure.com)  
 W: [www.groundsure.com](http://www.groundsure.com)

© Crown copyright and database rights 2018 Ordnance Survey 100035207

Production date: 19 October 2018

Map legend available at:  
[www.groundsure.com/sites/default/files/groundsure\\_legend.pdf](http://www.groundsure.com/sites/default/files/groundsure_legend.pdf)



**Site Details:**

Land North of Irlam Station

**Client Ref:** 4500355959  
**Report Ref:** GS-5545542  
**Grid Ref:** 371016, 393554

**Map Name:** Provisional

**Map date:** 1965-1966

**Scale:** 1:10,560

**Printed at:** 1:10,560



Surveyed N/A  
 Revised 1966  
 Edition N/A  
 Copyright 1966  
 Levelled N/A

Surveyed 1949  
 Revised 1965  
 Edition N/A  
 Copyright 1965  
 Levelled N/A



Produced by  
 Groundsure Insights  
 T: 08444 159000  
 E: [info@groundsure.com](mailto:info@groundsure.com)  
 W: [www.groundsure.com](http://www.groundsure.com)

© Crown copyright and database rights 2018 Ordnance Survey 100035207

Production date: 19 October 2018

Map legend available at:  
[www.groundsure.com/sites/default/files/groundsure\\_legend.pdf](http://www.groundsure.com/sites/default/files/groundsure_legend.pdf)



**Site Details:**

Land North of Irlam Station

**Client Ref:** 4500355959  
**Report Ref:** GS-5545542  
**Grid Ref:** 371016, 393554

**Map Name:** National Grid

**Map date:** 1981-1985

**Scale:** 1:10,000

**Printed at:** 1:10,000



Surveyed 1985  
 Revised 1985  
 Edition N/A  
 Copyright 1985  
 Levelled 1981

Surveyed 1975  
 Revised 1981  
 Edition N/A  
 Copyright 1981  
 Levelled 1976

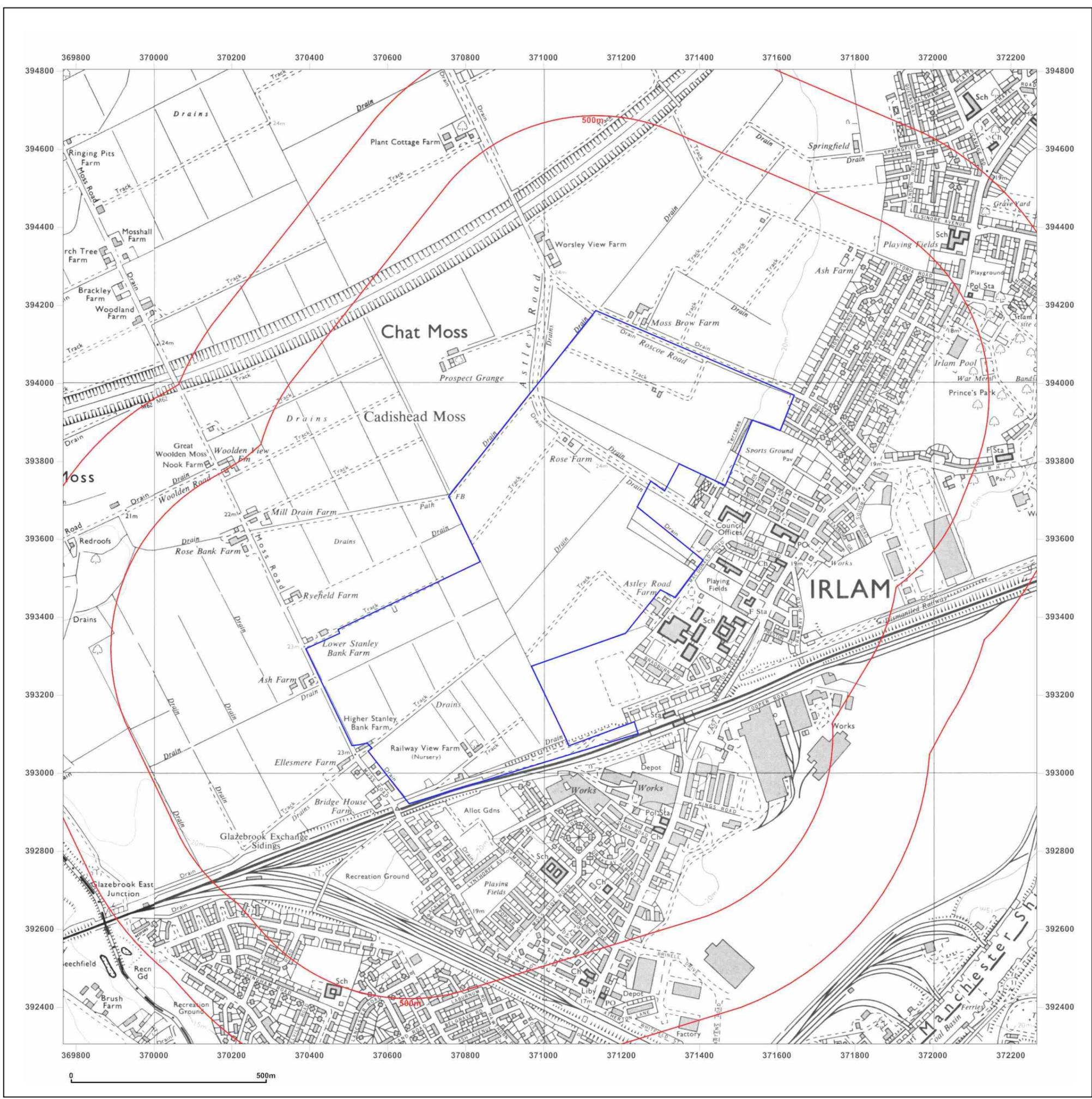


Produced by  
 Groundsure Insights  
 T: 08444 159000  
 E: [info@groundsure.com](mailto:info@groundsure.com)  
 W: [www.groundsure.com](http://www.groundsure.com)

© Crown copyright and database rights 2018 Ordnance Survey 100035207

Production date: 19 October 2018

Map legend available at:  
[www.groundsure.com/sites/default/files/groundsure\\_legend.pdf](http://www.groundsure.com/sites/default/files/groundsure_legend.pdf)



**Site Details:**

Land North of Irlam Station

**Client Ref:** 4500355959  
**Report Ref:** GS-5545542  
**Grid Ref:** 371016, 393554

**Map Name:** National Grid

**Map date:** 1990-1995

**Scale:** 1:10,000

**Printed at:** 1:10,000



Surveyed 1989  
 Revised 1990  
 Edition N/A  
 Copyright 1990  
 Levelled 1981

Surveyed 1975  
 Revised 1995  
 Edition N/A  
 Copyright 1995  
 Levelled 1981

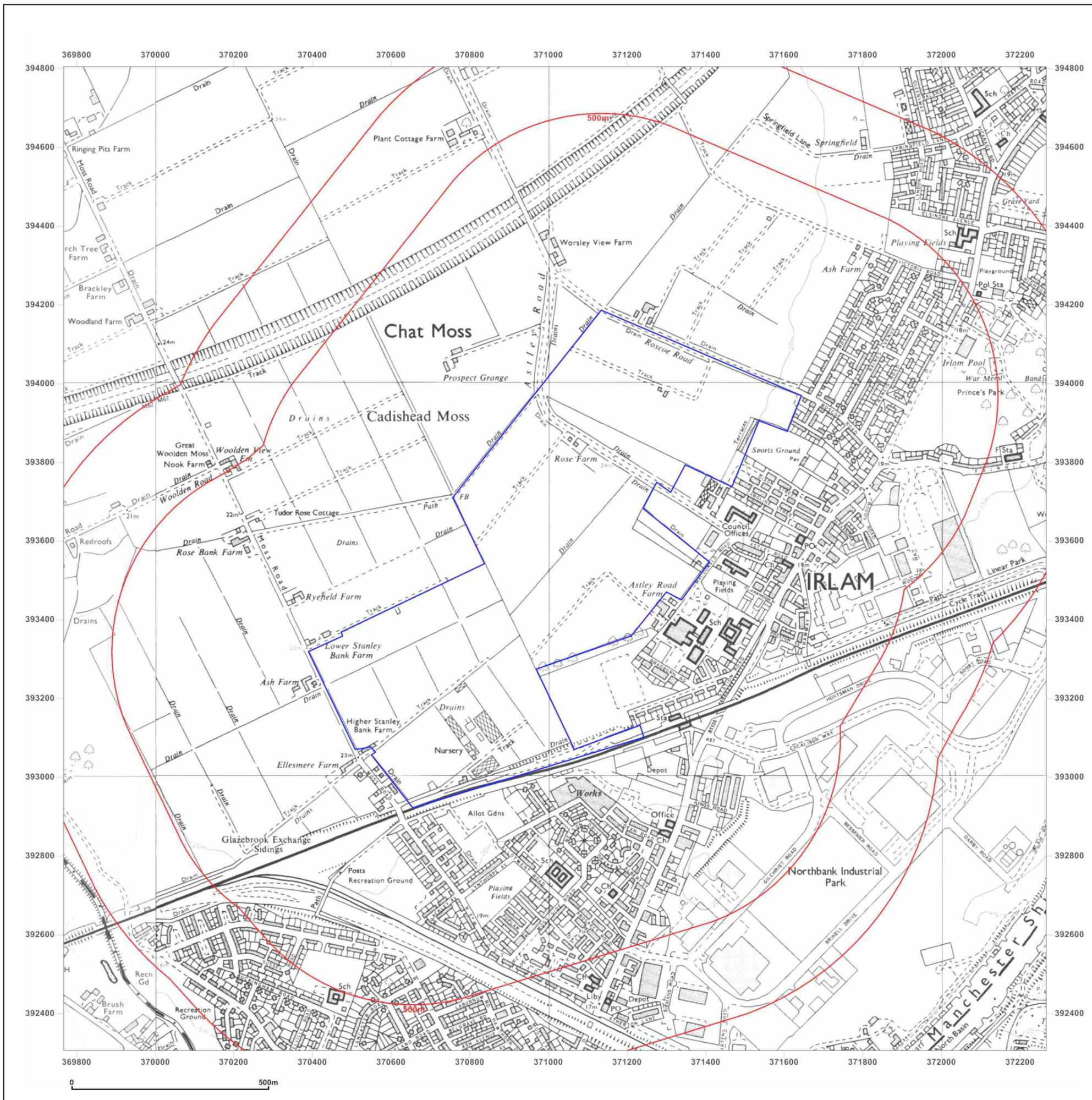


Produced by  
 Groundsure Insights  
 T: 08444 159000  
 E: [info@groundsure.com](mailto:info@groundsure.com)  
 W: [www.groundsure.com](http://www.groundsure.com)

© Crown copyright and database rights 2018 Ordnance Survey 100035207

Production date: 19 October 2018

Map legend available at:  
[www.groundsure.com/sites/default/files/groundsure\\_legend.pdf](http://www.groundsure.com/sites/default/files/groundsure_legend.pdf)





**Site Details:**

Land North of Irlam Station


**Client Ref:** 4500355959  
**Report Ref:** GS-5545542  
**Grid Ref:** 371016, 393554

**Map Name:** 1:10,000 Raster

**Map date:** 2002

**Scale:** 1:10,000

**Printed at:** 1:10,000



Produced by  
 Groundsure Insights  
 T: 08444 159000  
 E: [info@groundsure.com](mailto:info@groundsure.com)  
 W: [www.groundsure.com](http://www.groundsure.com)

© Crown copyright and database rights 2018 Ordnance Survey 100035207

Production date: 19 October 2018

Map legend available at:  
[www.groundsure.com/sites/default/files/groundsure\\_legend.pdf](http://www.groundsure.com/sites/default/files/groundsure_legend.pdf)



**Site Details:**

Land North of Irlam Station



**Client Ref:** 4500355959  
**Report Ref:** GS-5545542  
**Grid Ref:** 371016, 393554

**Map Name:** National Grid

**Map date:** 2010

**Scale:** 1:10,000

**Printed at:** 1:10,000

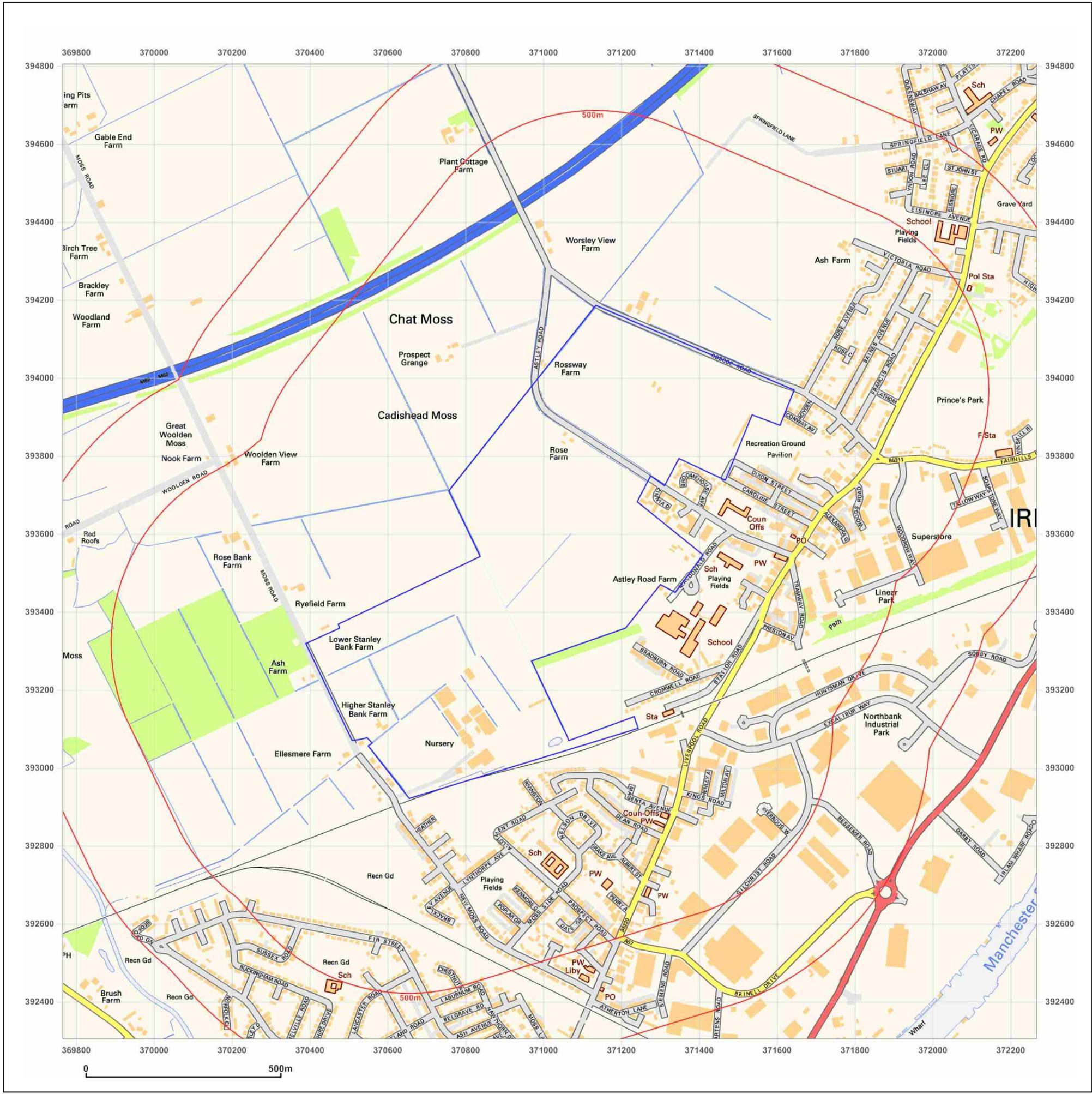


Produced by  
 Groundsure Insights  
 T: 08444 159000  
 E: [info@groundsure.com](mailto:info@groundsure.com)  
 W: [www.groundsure.com](http://www.groundsure.com)

© Crown copyright and database rights 2018 Ordnance Survey 100035207

Production date: 19 October 2018

Map legend available at:  
[www.groundsure.com/sites/default/files/groundsure\\_legend.pdf](http://www.groundsure.com/sites/default/files/groundsure_legend.pdf)



**Site Details:**

Land North of Irlam Station


**Client Ref:** 4500355959  
**Report Ref:** GS-5545542  
**Grid Ref:** 371016, 393554

**Map Name:** National Grid

**Map date:** 2014

**Scale:** 1:10,000

**Printed at:** 1:10,000



Produced by  
 Groundsure Insights  
 T: 08444 159000  
 E: [info@groundsure.com](mailto:info@groundsure.com)  
 W: [www.groundsure.com](http://www.groundsure.com)

© Crown copyright and database rights 2018 Ordnance Survey 100035207

Production date: 19 October 2018

Map legend available at:  
[www.groundsure.com/sites/default/files/groundsure\\_legend.pdf](http://www.groundsure.com/sites/default/files/groundsure_legend.pdf)

